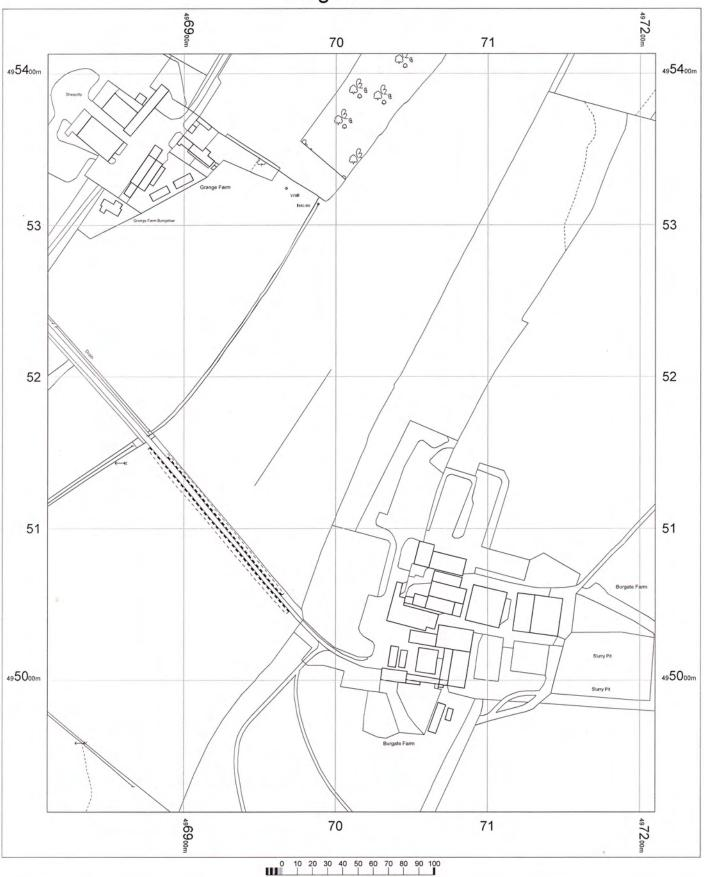
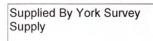
Burgate Farm





OS MasterMap 1250/2500/10000 scale 28 March 2014, ID: M4P-00311314 York Survey Supplies

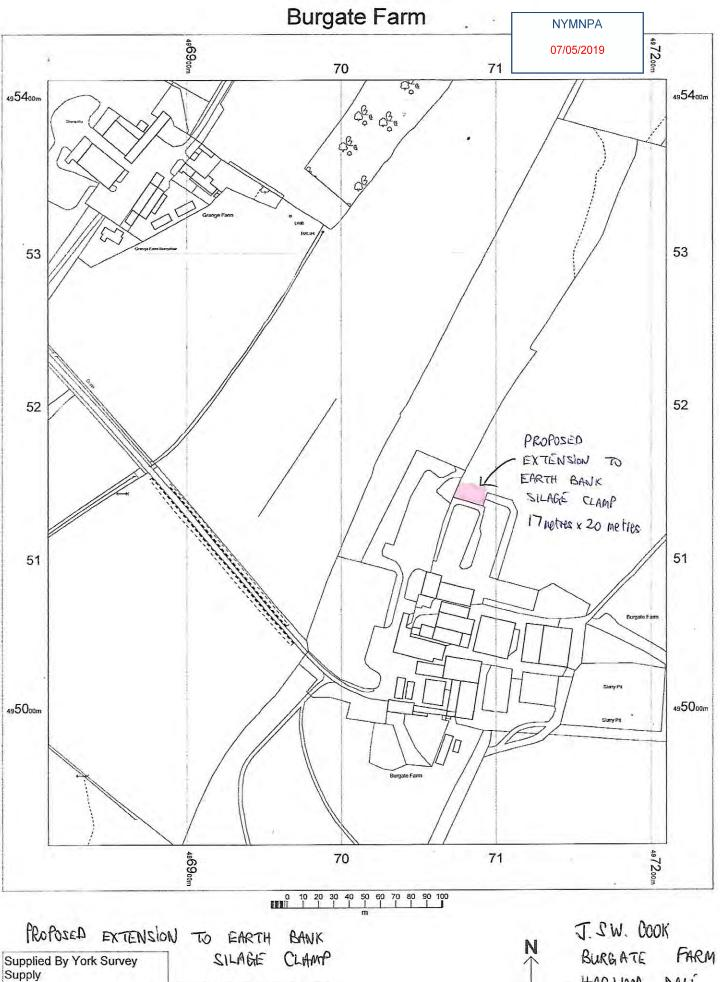
1:2500 scale print at A4, Centre: 497010 E, 495163 N

©Crown Copyright Ordnance Survey. Licence no. 100025026



NYMNPA 07/05/2019





FROPOSED EXTENSION TO EARTH BANK
Supplied By York Survey
Supply

OS MasterMap 1250/2500/10000 scale
28 March 2014, ID: M4P-00311314
York Survey Supplies

1:2500 scale print at A4, Centre: 497010 E, 495163 N

J. L'W. COOK

N BURGATE FARM

HAR WOOD DALE

SCAR BOROUBII

YOLG ODS