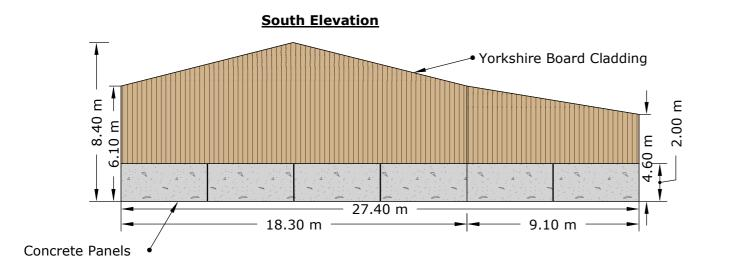


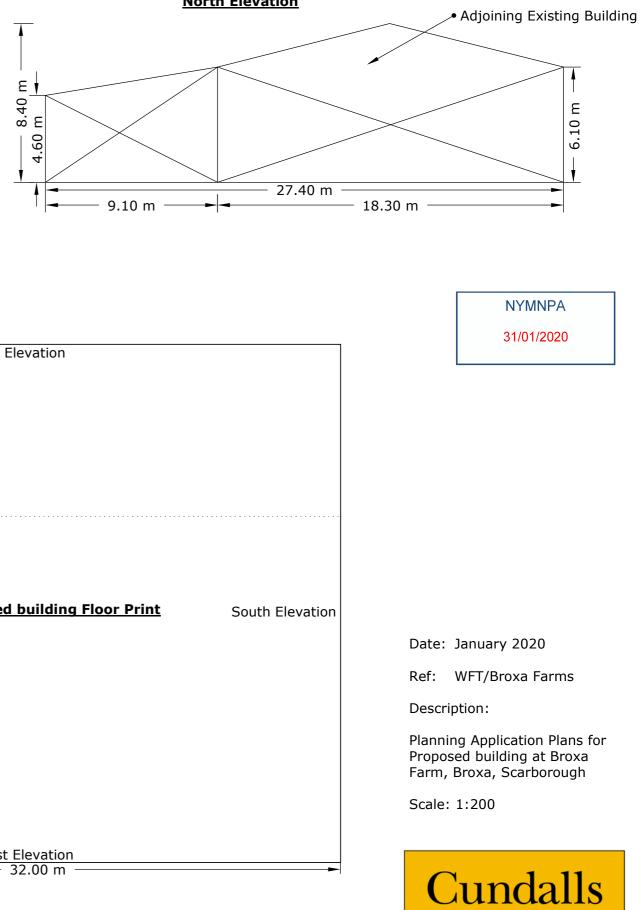
Applicant - J Swires, Broxa Farms





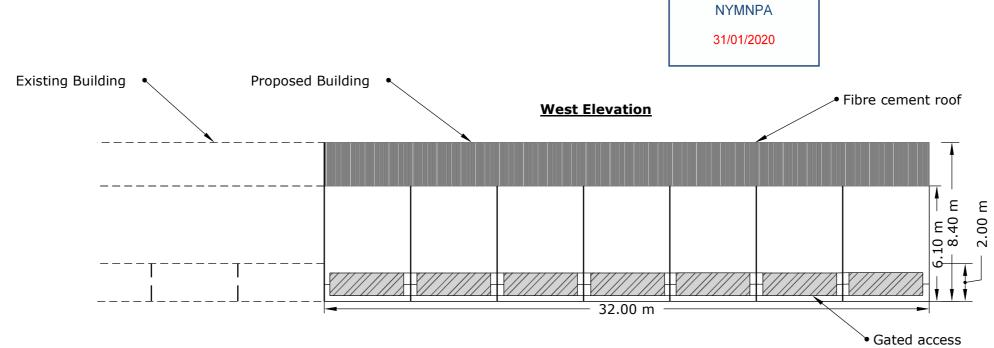
Ordnance Survey © Crown Copyright 2020. All Rights Reserved. Licence number 100022432 Plotted Scale - 1:1250. Paper Size - A4

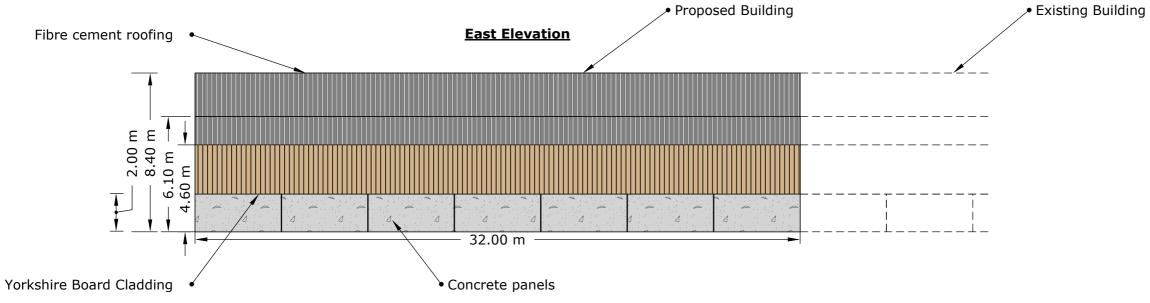




Å			East Elevation
 8			
- 9 10			
	27.40 m_	Existing Building floor print	North Elevation adjoining existing <u>Proposed building Floor Print</u> South Eleva building
- 18.30			
Ţ		27.40 m	West Elevation 32.00 m

North Elevation





4

Date: January 2020

Ref: WFT/Broxa Farms

Description:

Planning Application Plans for Proposed building at Broxa Farm, Broxa, Scarborough

Scale: 1:200

