

Date of Production: June 20th, 2024

Crown copyright and database rights 2024 Ordnance Survey OS100035409.

The representation of a road, track or path is no evidence of a right of way. The representation of features and lines is no evidence of a property boundary.

Order Licence Reference: SP61798





Ground Scale: 1:1250 Bottom Left: 484426 488157 Top Right: 484650 488381 Center: 484538 488269 Area: 224m x 224m

PERTOE LAND

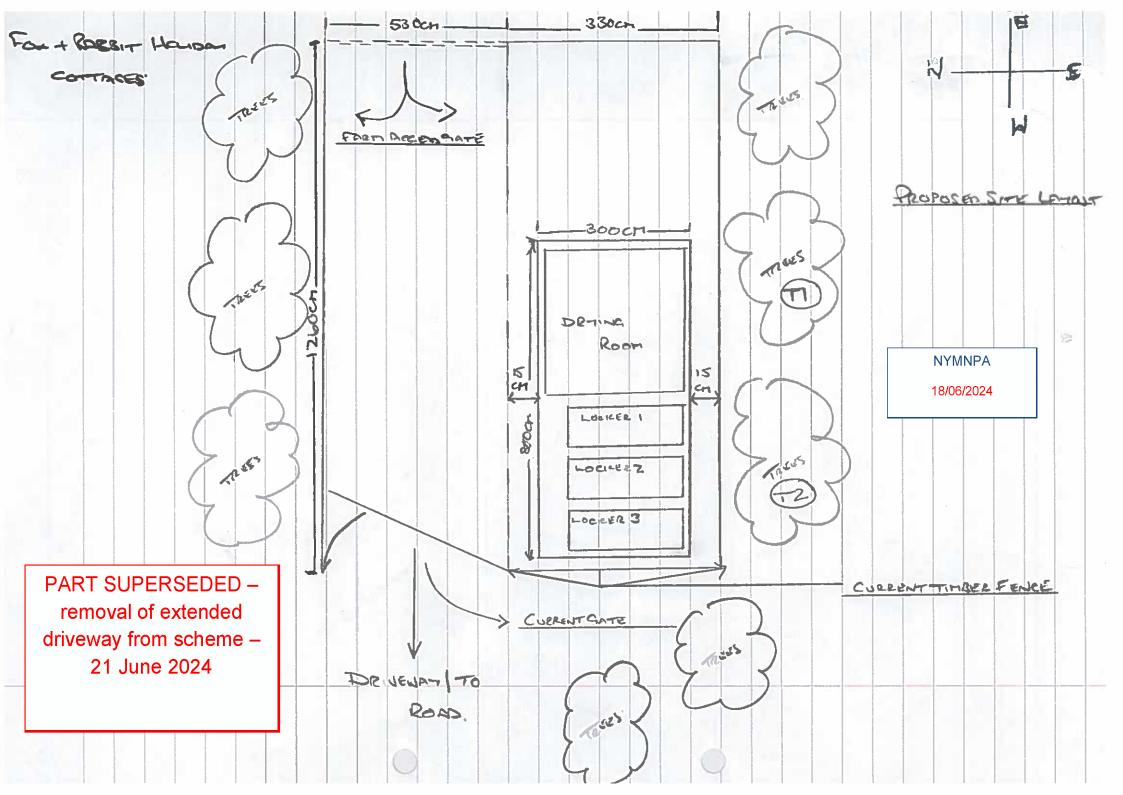
DEVELOPMENT AREACOTTAGES, LOCKTON LANE,
LOCKTON












DIMENSIONS OF THE REQUESTED BIKE LOCKERS



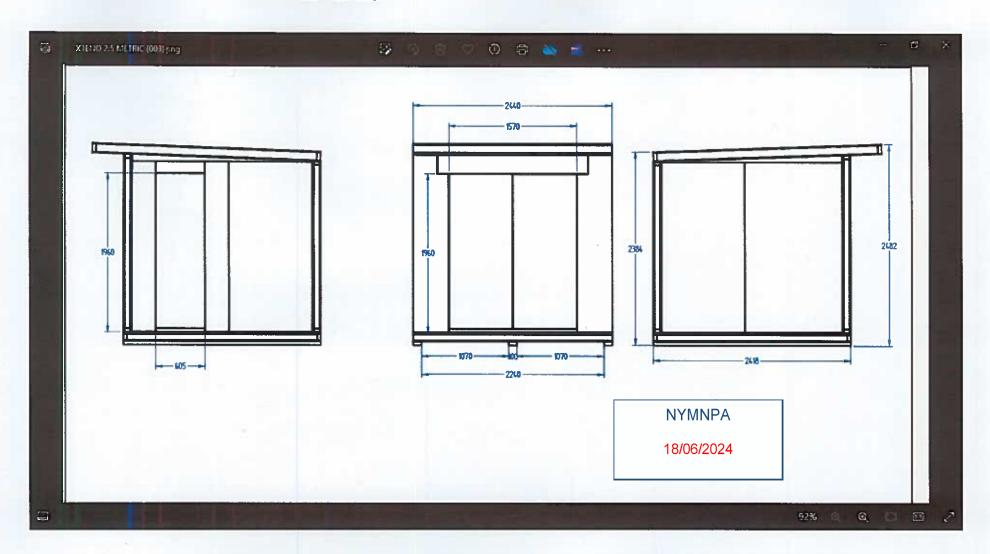
	Height (mm)	Width (mm)	Depth (mm)
External	1205	900	1900
Internal	1170	840	1800
Recommended Base	50	1000	2000
Colours Green V Ivory			

Fox + ROBSIT HOUSEN COTTACES

NYMNPA

18/06/2024

DIMENSIONS OF THE REQUESTED DETTE LOOM



FOT + RABBIT HOLDARY COTTAGES.